

#### Mayor Justin M. Bibb

## Cleveland City Planning Commission

August 2, 2024

#### **\*\*PLEASE MUTE YOUR MICROPHONE\*\***

Lillian Kuri, Commission Chair Joyce Pan Huang, Director Michael Bosak, Administrator







#### Preamble

IN COMPLIANCE WITH NOTIFICATION REQUIREMENTS OF OHIO'S OPEN MEETING LAW AND SECTION 101.021 OF THE CODIFIED ORDINANCES OF CLEVELAND, OHIO, 1976, NOTICE OF THIS MEETING HAS BEEN PUBLICLY POSTED. ALL BOARDS AND COMMISSIONS UNDER THE PURVIEW OF THE CITY PLANNING DEPARTMENT CONDUCTS ITS MEETINGS ACCORDING TO ROBERT'S RULES OF ORDER. ACTIONS DURING THE MEETING WILL BE TAKEN BY VOICE VOTE. RECUSALS FROM ANY VOTE DUE TO A CONFLICT OF INTEREST SHOULD BE STATED FOR THE RECORD PRIOR TO THE TAKING OF ANY VOTE. IN ORDER TO ENSURE THAT EVERYONE PARTICIPATING IN THE MEETING HAS THE OPPORTUNITY TO BE HEARD, WE ASK THAT YOU USE THE RAISE HAND FEATURE BEFORE ASKING A QUESTION OR MAKING A COMMENT. THE RAISE HAND FEATURE CAN BE FOUND IN THE PARTICIPANTS PANEL ON THE DESKTOP AND MOBILE VERSION AND ACTIVATED BY CLICKING THE HAND ICON. PLEASE WAIT FOR THE CHAIR OR FACILITATOR TO RECOGNIZE YOU AND BE SURE TO SELECT UNMUTE AND ANNOUNCE YOURSELF BEFORE YOU SPEAK. WHEN FINISHED SPEAKING, PLEASE LOWER YOUR HAND BY CLICKING ON THE RAISE HAND ICON AGAIN AND MUTE YOUR MICROPHONE.

WE WILL ALSO BE UTILIZING THE CHAT FEATURE TO COMMUNICATE WITH PARTICIPANTS. THE CHAT FEATURE CAN BE ACTIVATED BY CLICKING THE CHAT BUTTON LOCATED ON THE BOTTOM OF THE WEBEX SCREEN.

		CALL-IN USE	<b>RS CAN UNMUTE B</b>	Y USING *6			
						Participants Panel Chat Pane	
🞯 💁 City Planning	8	🖉 Unmute 🗸	Z Start video ↓	1 Share	··· ×	Participants	Chat ···
John Smith	<b>O</b> )						
M O Mike Public	o		August 2, 2024				

Preamble

ALL MEETING ACTIVITY IS BEING RECORDED VIA THE WebEx PLATFORM. THESE PROCEEDINGS ARE ALSO BEING LIVE STREAMED VIA YouTube.

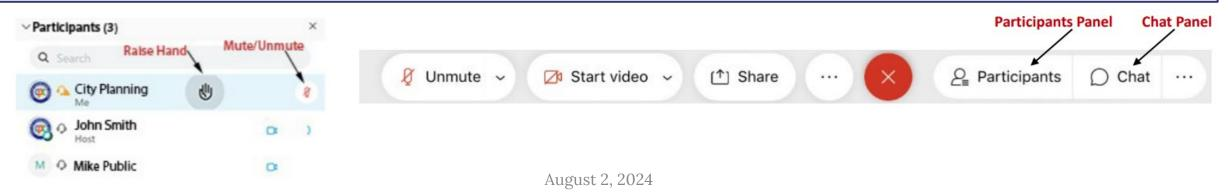
ALL REQUESTS TO SPEAK ON A PARTICULAR MATTER SUBMITTED THROUGH PROPER CHANNELS HAVE BEEN CONSIDERED. WE HAVE ALSO RECEIVED EMAILS FROM THOSE WHO HAVE PROVIDED WRITTEN COMMENT ON A PARTICULAR MATTER. PROPER CHANNELS FOR COMMENTS ARE LISTED BELOW.

COMMUNICATION WITH MEMBERS OF THIS BODY MUST FOLLOW PROPER CHANNELS FOR CONSIDERATION. ANY COMMENTS RECEIVED BY THE WEDNESDAY 12:00 PM DEADLINE ARE COLLECTED BY CITY PLANNING STAFF AND DISSEMINATED TO THE COMMISSION MEMBERS PRIOR TO ANY SCHEDULED MEETING.

Proper channels for public comment:

Sending an e-mail to the cityplanning@clevelandohio.gov address with a comment or a letter
Calling and/or leaving a message at 216-664-2210

• Sending a letter or dropping off comments at City Hall (601 Lakeside Avenue, Suite 501, Cleveland, OH 44114)



#### **Meeting Rules and Procedures**

- The Chair will call each agenda item and then each applicant will be invited to proceed through their presentation.
- Each presentation should be completed prior to questions and comments from the Commission, in order to facilitate a smooth presentation.
- Once the presentation has concluded, the Chair will ask Planning staff to summarize Design Review Committee recommendations and any public comments received.
- The deadline for public comments is noon on the Wednesday prior to any regularly scheduled City Planning Commission meeting and will be read into the record. Any comments received by the deadline are distributed to Commission members prior to the meeting through Dropbox. Staff will also identify any members of the public present and scheduled to speak.
- Public comment is allowed at the discretion of the Chair and any individual providing public comment is permitted two (2) minutes to speak to the agenda item in which they have an interest.
- The Chair will then request a recommendation from staff, if applicable.
- The Commission will then begin deliberations and project review.
- Any Commission member, except the Chair, may make a motion at any point after an agenda item has been called.

CITY PLANNING COMMISSION

Lillian Kuri, Chair

August Fluker, Vice Chair

Charles Slife, Council Member

Dr. Denise McCray-Scott

Erika Anthony

**Andrew Sargeant** 

Isabella McKnight

### Call to Order and Roll Call



### **Approval of Minutes from Previous Meeting**



### Lot Consolidations/Splits



For PPN# 016-24-098



**CITY PLANNING COMMISSION** 

August 2, 2024

Addresses: 3519 West 46th Street & 4520 Bush Avenue

Presenter: Anthony Taylor, Brick Rehab

# 3519 w 46<sup>th</sup> St Lot Split

City planning commission

7-8-2024

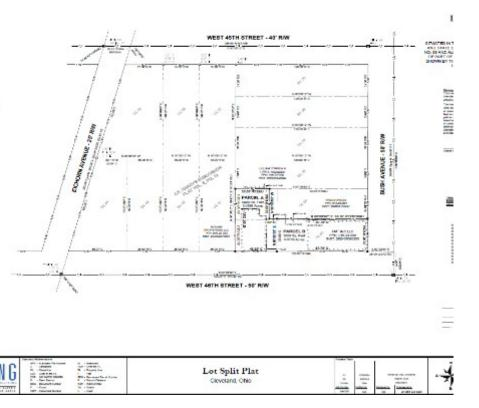
# Proposed Lot Split on 3519 W 46<sup>th</sup> st

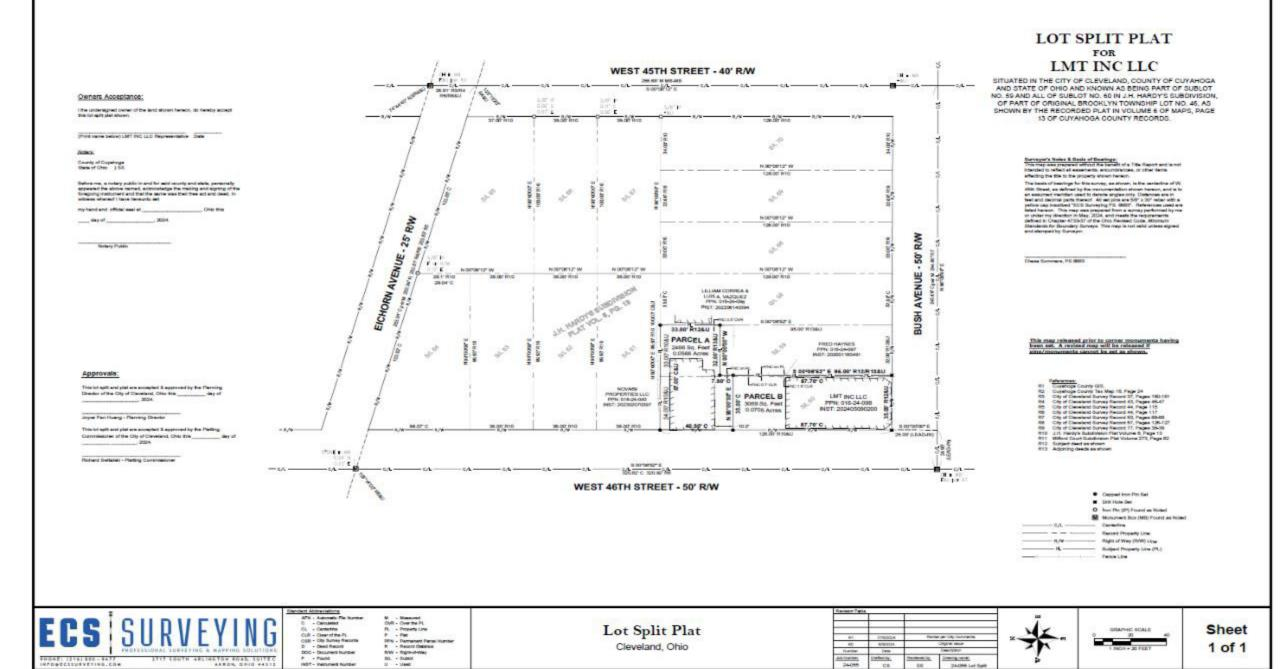
- Lmt Inc LLC purchased 3519 W 45<sup>th</sup> St in early May 2024
- Lmt doesn't occupy the unit they are occupied by tenants
- The plan is split 4520 Bush Ave lot and 3519 W 45<sup>th</sup> st into two separate parcels



# **Proposed Split**

- 3519 W 46<sup>th</sup> would gain additional 350 sq ft for total
- 2466 sq ft for the lot
- This would give the house an opportunity to install a c
- 4520 Bush Ave wouldn't gain any sq ft but lose 350 sq
- ft from the back yard for total of 3069 sq ft of lot space






# 3519 W 46<sup>th</sup> street Shot








#### 4520 Bush & 3519 W 46<sup>th</sup> Areil Shot





#### 4520 Bush & 3519 W 46<sup>th</sup> Areil Shot

### 3519 W 46<sup>th</sup> street Shot





### 3519 W 46<sup>th & 4520 Bush</sup> Separated meters

### 3519 W 46<sup>th</sup> Street Shot

# Site Plan for 3519 W 46<sup>th</sup> St & 4520 Bush rd.

- Both houses are on one parcel and want to have split so that it can be sold as separate property in the near future
- There is separate water meter and gas and electric for both parcel
- There is enough space for backyard and entry on both parcel in the event of fire or emergency



### Question?

### **Near West Design Review**



NW2024-xxx – Three-story Apartment Building New Construction: Seeking Schematic Design Approval

Project Address: 2032 West 26th Street

Project Representative: Wes Harper, Horton Harper Architects

Ward 3- Councilmember McCormack

SPA: Ohio City



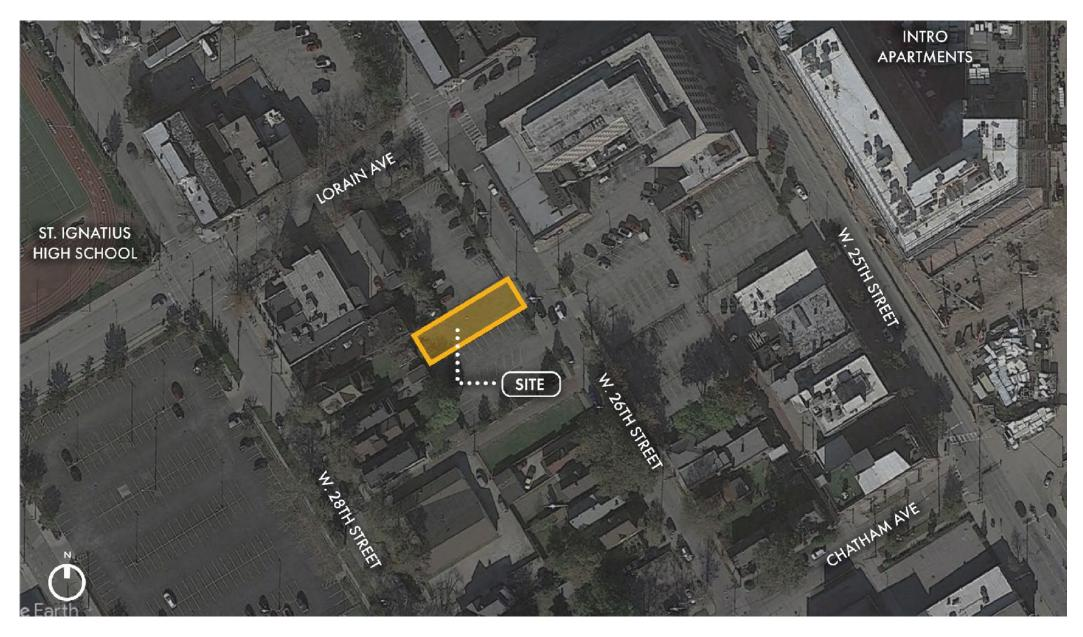
#### 2032 West 26th Apartments

Cleveland, OH December 29, 2023

#### AHAWARKETHOLSELLC










Context Photos View of site looking SW






Context Photos W 26th Street looking North




Context Photos View of Site looking West



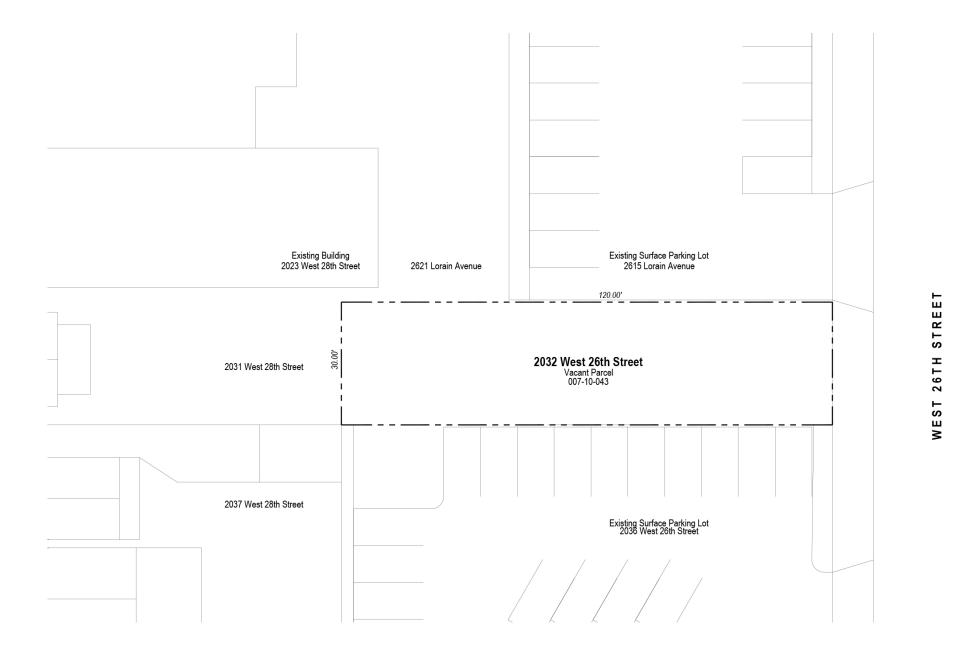
Context Photos W26th & Keene Court Looking South



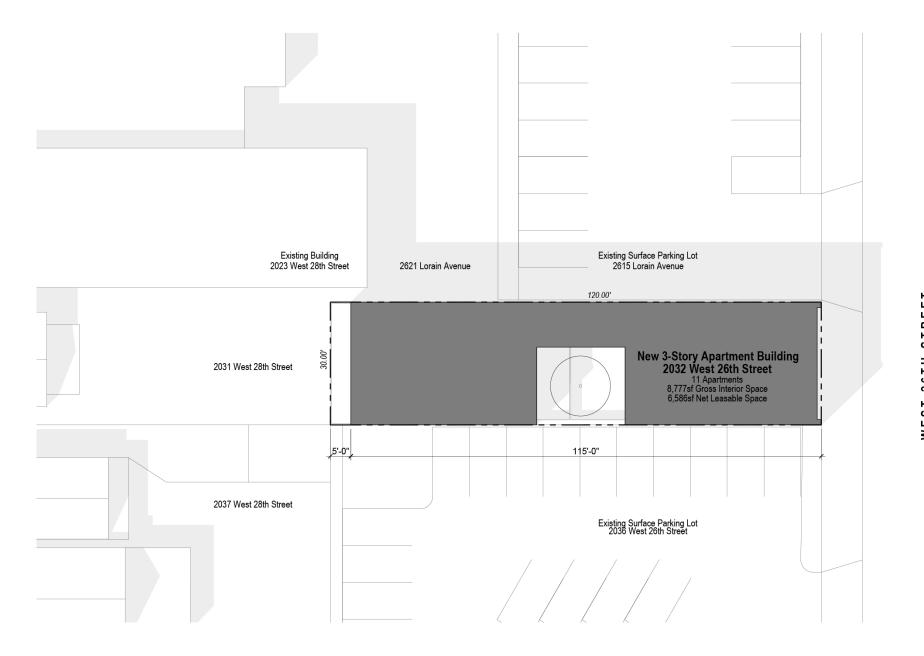
Context Photos W26th Looking North from Keene Court











WEST 26TH STREET

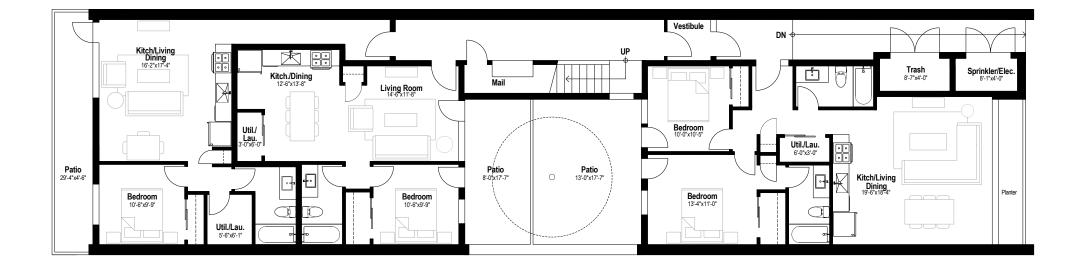


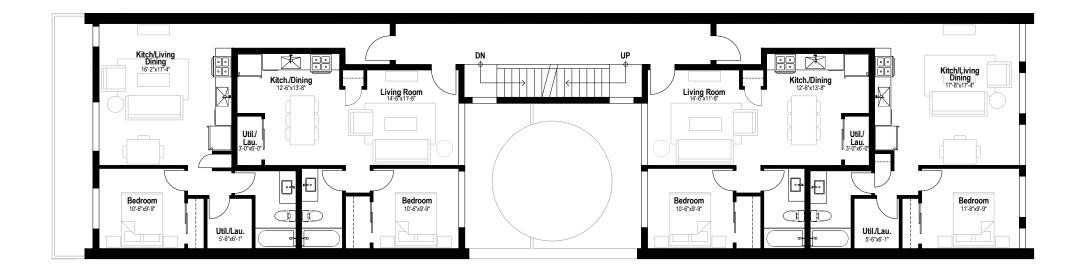


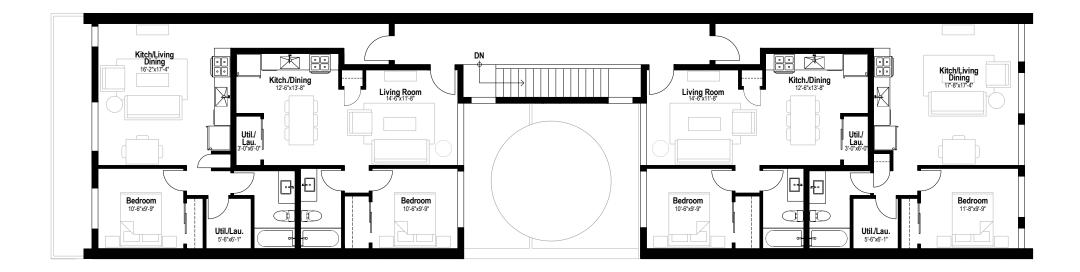


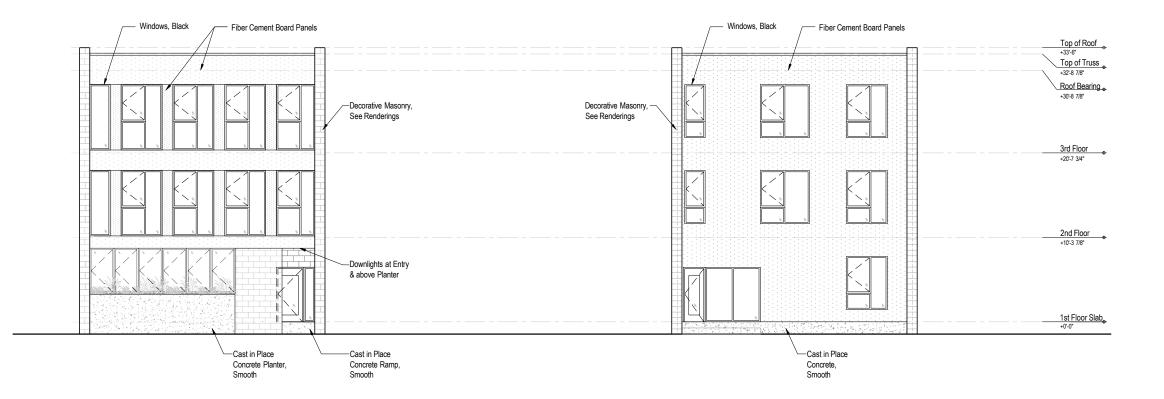











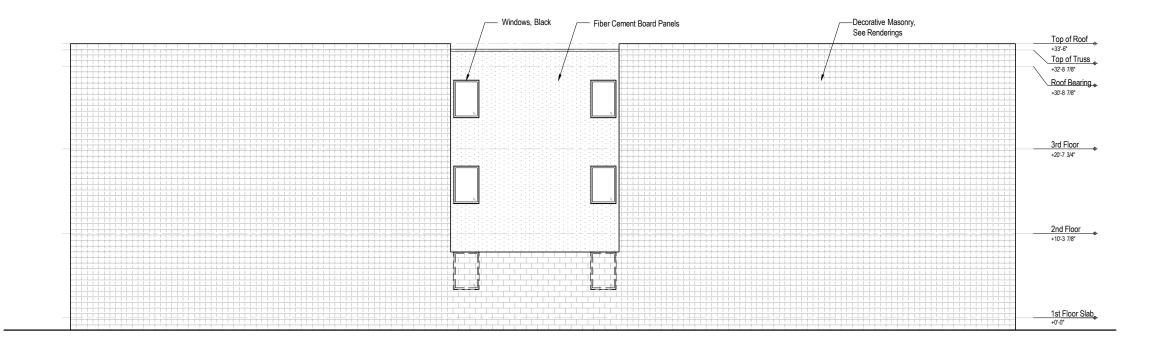


East Elevation

West Elevation



North Elevation



South Elevation







Decorative masonry, alternating colors

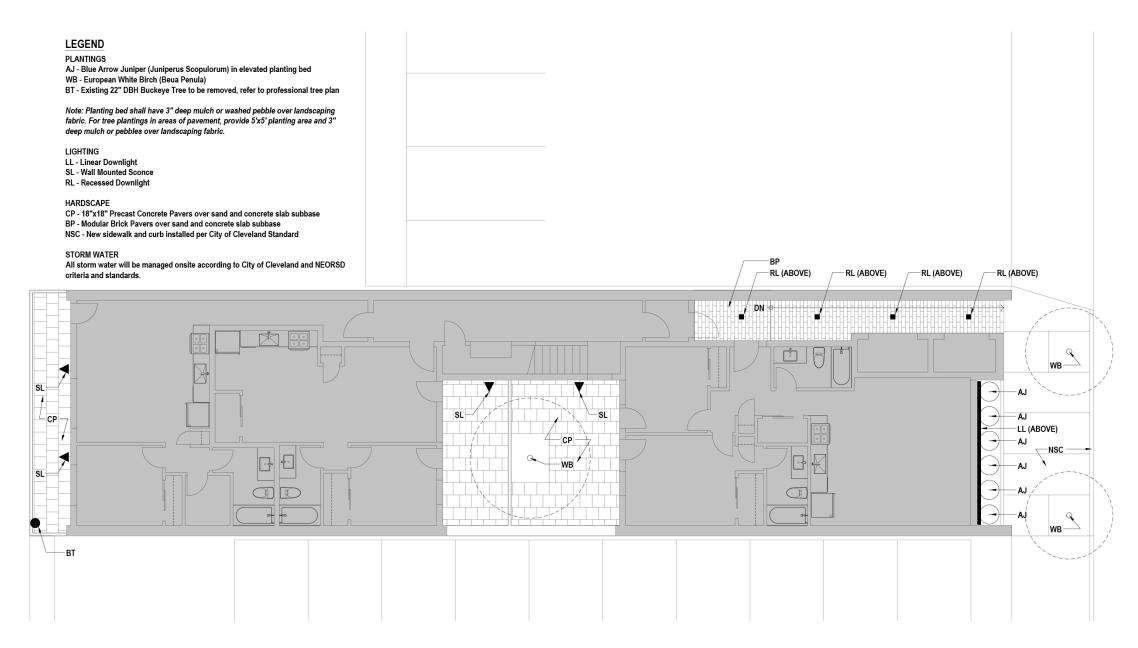
Cast in place concrete foundation

Fiber cement board panel cladding, gray



Various plantings with lighting

Window frames, dark bronze



John Palmer ISA Board Certified Master Arborist<sup>®</sup> ISA Tree Risk Assessment Qualified #OH-6319B Cleveland, OH USA

December 29th, 2023

#### Westleigh Harper

HORTON HARPER ARCHITECTS The Caxton Building 812 Huron Road E, Suite 305 Cleveland, Ohio 44115

#### Westleigh,

Here is my inventory and assessment of the trees at the multiple properties you requested.

I visited the sites on December 27th 2023. I walked as much of the sites as was safely available to me to inventory the necessary trees. For trees I was unable to get close enough to, I estimated their size and species. There were homes and businesses near some of the trees and I didn't want to be seen as a trespasser. If a more detailed examination of them is necessary, I'm happy to go back with the proper permissions and assess them. With the leaves being off most of the trees, those I viewed from a distance made it harder to determine what the exact species was.

Since this is the dormant season, tree ID can be difficult with only buds, bud scars, and trunk texture to use for identification, plus in most tree species there is a difference between immature and mature bark. Tree ID was made to best of my ability and knowledge.

As with most Cleveland properties, there are a lot of invasive or undesirable tree species on the site.

Here is how I would categorize the trees on the sites (not city owned) by species.

Siberian Elm – Non-native, invasive and not desirable Mulberry – Native, vigorous, aggressive growing root system, not desirable Tree Of Heaven – Non-native, vigorous grower, invasive, not desirable Crabapple – Native, ornamental, desirable especially in small spaces Silver Maple – Native, fast grower, often poor structure, weak wooded, not desirable. Buckeye – Native, slightly messy, desirable in the right location Cottonwood – Native, aggressive grower, messy, can grow quite large, acceptable in the right location

Most of the trees inventoried were either classified as non-native or "invasive", or an undesirable species, and not listed on the "Species Selection Matrix" published by the City of Cleveland in the Cleveland Tree Plan. (Appendix A, A Guide for Species Selection, 2015) Trees with "co-dominant" trunks were classified by DBH of each individual trunk (where possible), and listed accordingly. I believe that to be the best way to most consistently categorize them. All trees were evaluated and assessed according to ANSI A300 Arboricultural industry standards and BMP's.

My inventory of the trees is as follows: (DBH = Diameter At Breast Height)

#### Property

#### 2032 W. 26th St.

This property has one tree on it, if the property extends all the way to the garage. It was unclear to me where the property line to the west was located.

22" DBH Buckeye (could not get close enough for an exact measurement)

If the tree is on the property, it has a significant lean to the south, and is already contacting the garage next to it. Regardless of the species, it is not a desirable tree, with a high likelihood of failure, and should be removed.

Trees that are below 4" DBH, are not included in this survey, as well as brush.

Additionally, since tree roots grow laterally and not deep, and can grow 2 to 3 times the diameter of the "drip line" of the canopy, any trees remaining near construction work, may have existing roots damaged or cut and as a result, and could then be more prone to failure after losing a portion of their root system. Research done by Bartlett Research in N. Carolina (Tom Smiley) indicates that "tension" roots, growing in the direction of the prevailing wind, are the most important roots for tree stability. Any trees remaining that have these tension roots cut or damaged may be more likely to experience decline and destabilization.

Any trees remaining that have surrounding soil compacted or destroyed by the construction process, may no longer be able to develop roots into the surrounding soil to help the tree rebound from the construction process. Research shows that soil compacted to greater than 80% Proctor density, will become impenetrable to roots. This "root limiting bulk density" should be determined and measured before considering leaving any trees on or near a construction site.

And, finally, hydrology is important for any remaining trees. Most trees have grown in a specific hydrologic profile for decades. Any change to that profile (how and where that water moves) can be detrimental to existing tree health. Caution should be used around any remaining trees.

Thank you again for allowing me some small input into this project. If I can be of additional assistance, just let me know.

John Palmer ISA Board Certified Master Arborist (#OH 6319B) ISA Tree Risk Assessment Qualified (TRAQ) Consultant. Lecturer. Author. Trainer. Past Marketing Chair, Ohio Chapter of ISA Ph: 440.227.8158

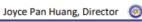
# **Cleveland City Planning Commission**

### **Staff Report**



August 2, 2024





601 Lakeside Avenue, Room 501, Cleveland, OH. 44114 T: (216) 664-2210 F: (216) 664-3281 I www.planning.city.cleveland.oh.us

Disapprove

### Near West Design Review Advisory Committee Meeting Motion and Report Form

Meeting Location: Virtual, 8:00 AM

Case Number:	NW 2024-012	Meeting Date: July 24th, 2024					
Project Name:	2032 W 26th Apartments	Ward #: 3					
Project Address:	2032 W 26th						
Project Rep. :	Westleigh Harper						
Existing Use:	New Construction	Proposed Use: Residential					
Project Scope: Net	w 11-Unit development						

Design Review Level Applied For:	Schematic Approval
----------------------------------	--------------------

### Motion by Design Review Committee:

Approve (as presented) Approve (with stated conditions)



### Conditions:

1st Pasquale; 2nd John G

Recommendations to study alternative masonry opportunities or variation to add depth, add additional lighting as well as show placement and types, add landscaping

Committee Action:			{1 = First; 2 = Second; R = Recusal Yea = Yes; Nay = No; Abst. = Abstain; Pres. = Present}			
Contreras		🗆 Yea 🗆 Nay	Abst. Pres.	Madera	🔳 Yea 🗆 Nay	🗆 Abst. 🔳 Pres.
Esposito		🗎 Yea 🗆 Nay	🗆 Abst. 🔳 Pres.	Rakaukas	🗆 Yea 🗆 Nay	Abst. Pres.
Gallagher		🔳 Yea 🗆 Nay	🗆 Abst. 🔳 Pres.	Sandoval	🔳 Yea 🗆 Nay	🗆 Abst. 🔳 Pres.
Gardin		🗎 Yea 🗆 Nay	🗆 Abst. 🔳 Pres.	Schmidt	🗆 Yea 🗆 Nay	Abst. Pres.
Hart		🗆 Yea 🗆 Nay	Abst. Pres.		🗆 Yea 🗆 Nay	Abst. Pres.
Jurca	(C)	🔳 Yea 🗆 Nay	🗆 Abst. 🔳 Pres.			

Applicant Signature & Date: Virtual Meeting – No Signature Required

# **Cleveland City Planning Commission**

### Euclid Corridor Buckeye Design Review



August 2, 2024

CITY of CLEVELAND

**CITY PLANNING COMMISSION** 

August 2, 2024

ECB2024-017 – CWRU Humanities Building massing study: Seeking Conceptual Approval

**Project Address: 11333 Bellflower Avenue** 

Project Representative: Michael Bruder, CWRU

# NEW HUMANITIES BUILDING Conceptual Design Review

Cleveland Planning Commission Meeting August 2, 2024



## Long Term Vision for the Site

- CWRU purchased the land and structure in 2022 from Lamda Chapter Corp. with the intent to develop the land for university programming
- CWRU's 10-year campus master plan (in progress) will guide future development
- Prominent site envisioned to be more than just a parking lot
- Site is envisioned to consolidate the university's humanities programs into a single 100-150k square foot facility

## Our Commitment to Positive Redevelopment

- Space for humanities programs are a high priority due to increasing enrollment and student needs
- CWRU is committed to the overall humanities project, but we are in the very early stages of development
- To date, CWRU has invested over \$100k in programmatic and conceptual design for a humanities building on this site

# Design Drivers for a future Humanities Building

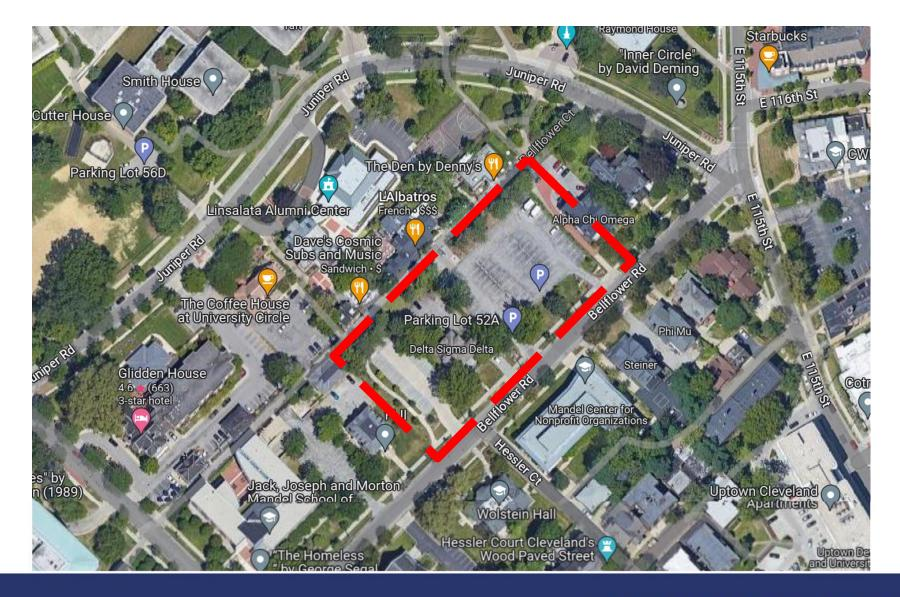
- Respect the existing context, scaling, and massing while positively contributing to the campus and community
- Enhance pedestrian connectivity to other parts of campus
- Replace current surface parking with an underground deck to support the area's parking needs







CURRENT HUMANITIES LOCATIONS PROPOSED CONSOLIDATED LOCATION





11333 BELLFLOWER ROAD SITE LOCATION









11333 BELLFLOWER ROAD SURROUNDING CONTEXT



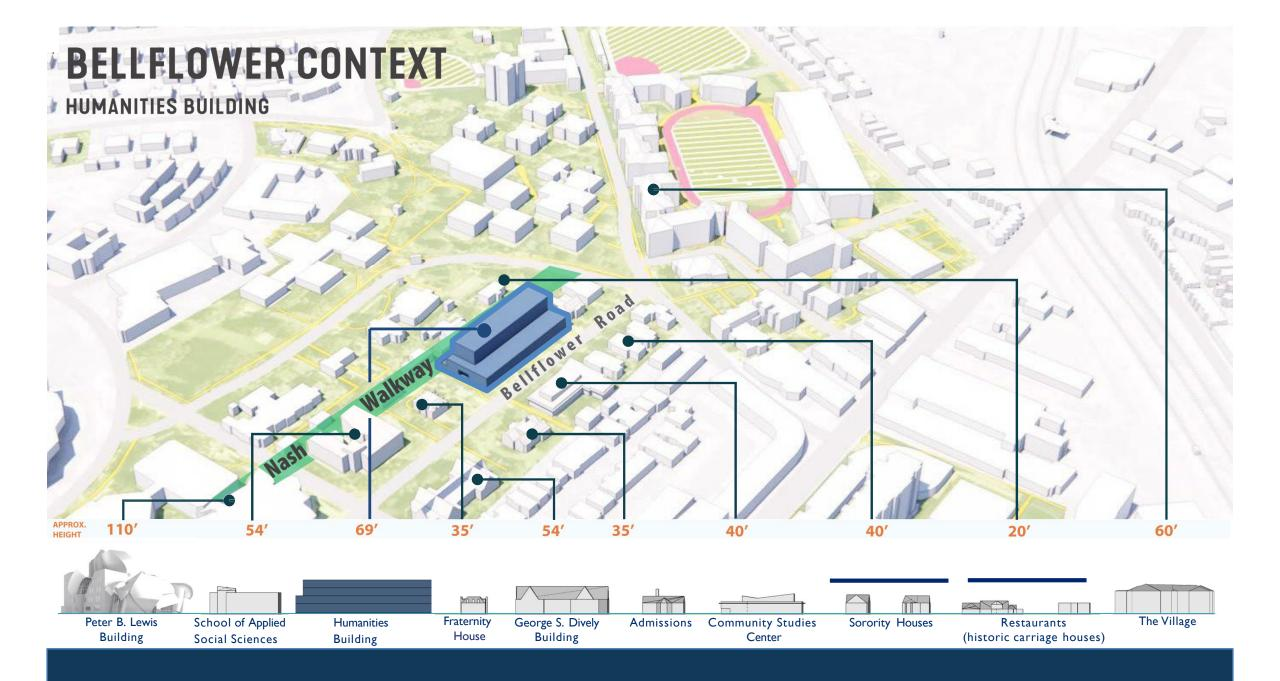
### CONCEPTUAL SITE DESIGN




# PROPOSED INITIAL MASSING SUMMARY


AREA – 115,000 GSF HEIGHT – 69' PARKING GARAGE – 150 SPACES SCALE - 3 FLOORS PROGRAMMABLE SPACE + PENTHOUSE PROPOSED FLOOR TO FLOOR – 18' FIRST FLOOR, 15'-4" UPPER FLOORS SURFACE PARKING – 10 SPACES














## THANK YOU.

# QUESTIONS?



# **Cleveland City Planning Commission**

### **Staff Report**



August 2, 2024

ECB2024-014 – Proposed Demolition of a 1½-Story Residential Structure: Seeking Final Approval per §341.08 of the Cleveland Codified Ordinances

**Project Address: 11333 Bellflower Avenue** 

Project Representative: Michael Bruder, CWRU



**CITY PLANNING COMMISSION** 

### 11333 BELLFLOWER ROAD (WARD 9) Existing Building Demolition

Cleveland Planning Commission Meeting August 2, 2024



## Long Term Vision for the Site

- CWRU purchased the land and structure in 2022 from Lamda Chapter Corp. with the intent to develop the land for university programming
- CWRU's 10-year campus master plan (in progress) will guide future development
- Prominent site envisioned to be more than just a parking lot
- Site is envisioned to consolidate the university's humanities programs into a single 100-150k square foot facility

### Our Commitment to Positive Redevelopment

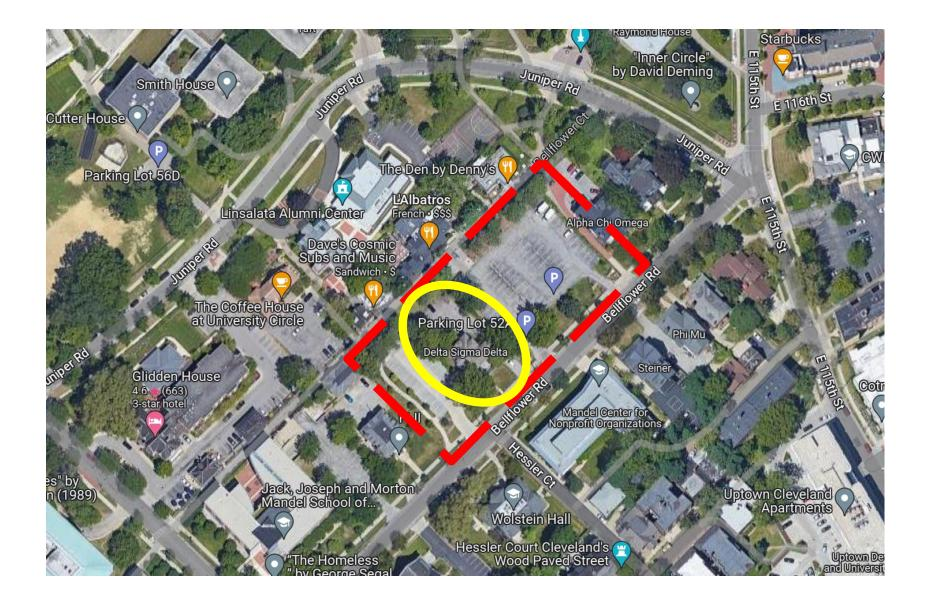
- Space for humanities programs are a high priority due to increasing enrollment and student needs
- CWRU is committed to the overall humanities project, but we are in the very early stages of development
- To date, CWRU has invested over \$100k in programmatic and conceptual design for a humanities building on this site

## Existing Structure at 11333 Bellflower Rd


- Requesting CPC approval to demolish existing structure
- Former fraternity house has been unoccupied since 2022 and is in a dilapidated state
- Current condition was caused through neglect by previous owner (CWRU cleaned-out, abated, and boarded-up for safety)
- Building's prominent location (across from our Admissions Center) reflects poorly on the campus and the city

### Existing Structure at 11333 Bellflower Rd

- Structure is not historical/local landmark, nor is it in a historic district
- No economic viability for rehabilitation
  - Minimal square footage, no ADA accessibility, no need for this type of 'housing' space, and major costs to bring up to code
- Letters of support from Council President Blaine A. Griffin, Ward 9 Councilman Kevin Conwell, and Bellflower resident George Forbes










BELLFLOWER FACADE

EAST FACADE

WEST FACADE





REAR (NORTH) FACADE

REAR ENTRY





### THANK YOU.

### QUESTIONS?



# **Cleveland City Planning Commission**

### **Staff Report**





#### Euclid Corridor Design Review District

Design Review Advisory Committee

Meeting Motion and Report Form

Meeting Location: MidTown Cleveland Offices located at 5000 Euclid Ave.

Case Number: EC 2023-013		Meeting Date:	06/15/2023
Project Name:	Delta Sigma Delta Building demolition		
Project Address:	11333 Bellflower Road		
Contact Person:	Joanne Brown		
Architect/Contractor:			
General Description:			

Motion by Design Review Committee:

Disapproved Approve:

Disapprove:

Abstain:

Non-Voting Members:

Motion for disapproval: Holland Second: Pace Voting members in favor: Rothenberg, Augoustidis, Holland, Madison, Pace, Trotta, Sargeant Abstain: Brown Non-voting present: Scott, Provolt



#### CITY OF CLEVELAND

Office of the Council

www.clevelandcitycouncil.org

#### Kevin Conwell COUNCIL MEMBER, WARD 9

COMMITTEES: Health, Human Services & the Arts - Chair + Finance, Diversity, Equity & Inclusion + Operations + Rules

#### July 29, 2024

Lillian Kuri Chair Cleveland Planning Commission 601 Lakeside Avenue Room 501 Cleveland, Ohio 44114

Dear Chairwoman Kuri,

I write to you in support of Case Western Reserve's request to tear down the building located at 11333 Bellflower Road. I have had the opportunity to see the building up close and it is in terrible condition. One of my primary concerns as a Councilman is for the safety and wellbeing of my constituents. Vacant buildings, as we have seen time and again, pose a significant safety risk to the neighborhood. I regularly walk and drive my ward to ensure that young people have safe walking routes to school and when I encounter vacant and abandoned buildings, I work quickly with Building and Housing to make sure those building are either secured or razed. Whether it be from criminals looking to vandalize or worse, rodents and other animals taking up residence, vacant building cause problems.

It is my understanding that Case is planning to build on this site in the near future. With that being the case, I would much rather the building be razed now instead of waiting until they are ready to build the new building. There is no sense in having another building sit vacant unnecessarily.

If you have any questions, comments, or concerns, please contact my office at (216) 664-4252 or at kconwell@clevelandcitycouncil.org.

Sincerely yours,

Kevin Conwell Cleveland City Councilman, Ward 9

July 26, 2024

Cleveland Planning Commission 601 Lakeside Avenue Room 501 Cleveland, Ohio 44114

Dear Planning Commission Members:

I would like to express my support for the demolition of the former Dental Fraternity Building located at 11333 Bellflower Road. As the only single-family homeowner on the street, I have a unique perspective and interest, and having lived here since the late 1980s, I have witnessed a lot of change on the street over the years.

I enjoy living on the Case Western Reserve Campus and appreciate the investments and enhancements that the University has made on Bellflower. In my time of living on the street, I have witnessed the construction and later renovation of the Mandel School Building, the construction of the Peter B. Lewis Building and the Mandel Center building. They have created more green space in the area where the old Cinematheque used to be. And they have maintained and preserved many of the older houses on the street, converting them into usable building the fit the University's needs.

These additions and renovations have positively contributed to the aesthetics of the street and have made my time living on the street enjoyable. The exception to the beauty of the street however is the former Dental Fraternity building. The building had long been neglected when it served as the fraternity house and is a complete eyesore and blight on the street. In the short term, I would much rather see an expanded parking lot than the current ugly building that exists today. It is my understanding that the University plans to build on that site in the near future so it makes sense to just tear the building down now.

Thank you for your consideration.

Sincerely. George Forbes

George Forbes Resident 11430 Bellflower Road

#### www.clevelandcitycouncil.org



CITY OF CLEVELAND Office of the Council

#### Blaine A. Griffin PRESIDENT OF COUNCIL

COUNCIL MEMBER, WARD 6 COMMITTEES: Finance, Diversity, Equity & Inclusion - Chair • Rules - Chair • Mayor's Appointments • Operations

July 26, 2024

Cleveland Planning Commission 601 Lakeside Avenue Room 501 Cleveland, Ohio 44114

Dear Planning Commission Members:

I would like to express my support for the demolition of the former Delta Tau Delta building at 11333 Bellflower Road. The property is adjacent to Ward 6 and sits directly across the street from the CWRU Admissions office. Having a vacant building in poor condition directly across the street from where prospective students and parents have their first encounter with the University does not send a good first impression. We want to be supportive of the University's efforts to recruit the best and brightest to Cleveland and having that building there does not help with that goal.

Additionally, I am in support of the University's intention to construct a new building to house their Humanities program. The original location that was considered for this building was at the park like green space know as East Bell Commons. I think that it works better, from a community perspective, to maintain that space as a green space and to instead build where the vacant building sits.

I hope that the Planning Commission will approve the request to raze the building at 11333 Bellflower.

Sincerely,

Blaine a. Guffin

Blaine A. Griffin Council President Cleveland City Council

Dear Cleveland City Planning Commission,

I'm writing with regards to 11333 Bellflower Road. I'd like to kindly request that you don't approve demolition of this grand home in the former Wade Park Allotment for a surface parking lot. We've seen too many examples of demolition with intentions to develop result in surface parking lots which remain parking lots for decades.

Should the Humanities Center come to fruition, please, please, please, remove street parking from around the exit off of Hessler Court on Bellflower Road. Daylighting the intersection of Hessler Court and the Humanity Center's proposed drive aisle for their surface parking lot (to the west of the building) will be crucial for the safety of pedestrians and drivers.

At this time, leaving Hessler Court onto Bellflower is treacherous for both pedestrians crossing Hessler Court and for drivers. Cars parked on the south side of Bellflower, on either side of Hessler Court make visibility horrendous. This coupled with the abundant pedestrian traffic between students' classes, makes this intersection very dangerous.

I've included a photo with the yellow highlighting showing the sidewalk that's heavily traversed by students and a red circle, where intersection daylighting should be implemented and enforced.

Thank you for your service and your attention to my concerns. Please be in touch with any questions.

Sincerely,

Laura Cyrocki Hessler Neighborhood Association, President

# **Cleveland City Planning Commission**

### Special Presentations-Public Art



Western Avenue Mural: Seeking Final Approval

Location: 10516 Western Avenue

**Presenter: Bob Buttriss, Cleveland Renovation** 



**CITY PLANNING COMMISSION** 

#### Western Avenue Mural Project Summary

#### Overview

The proposed project aims to transform the western exterior facade of 10516 Western Avenue into a vibrant canvas that might elevate the Cleveland neighborhood community spirit through a largescale mural. This initiative not only seeks to beautify the industrial landscape but also to foster a sense of beauty and pride among residents and visitors alike.

#### Concept

The mural will be a collaborative effort between local artists and community members, drawing inspiration from The Cudell neighborhoods rich history, diverse demographics, and a desire enhance our surroundings. The design will incorporate elements that bring a serene beauty the city while paying homage to its historical significance and community spirit.

#### Artistic Vision

Utilizing a blend of tranquil colors and artistic detailing, the mural will capture the essence of a new dawn with endless possibilities that may express themselves through cultural diversity, environmental sustainability, and community symbolizing unity and progress.

#### Execution

The mural will be created using, a high-quality waterborne urethane modified acrylic primer, Latitude exterior latex paint and anti-graffiti coating to ensure longevity and minimal maintenance. Local artists have collaborated closely with community members to refine the design and ensure it resonates with the public.

#### Impact

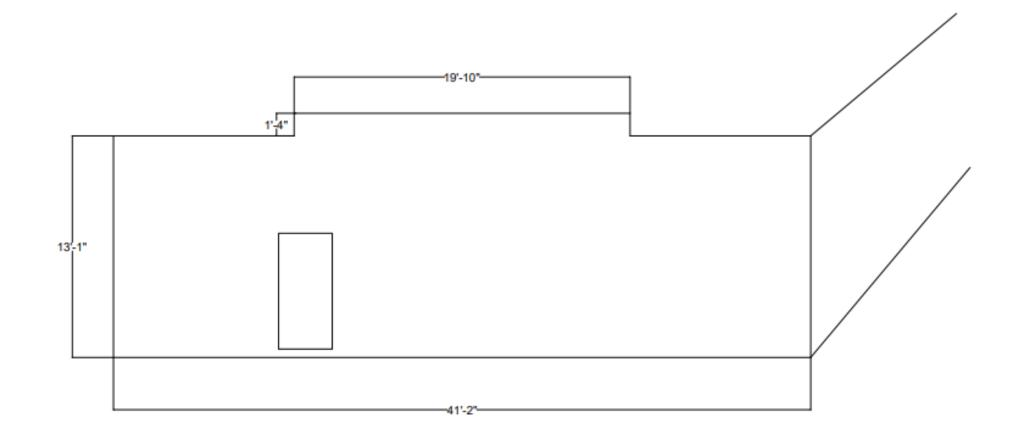
Beyond its aesthetic appeal, the mural aims to stimulate dialogue and inspire civic engagement. By transforming an ordinary structure into a work of art, the project seeks to foster a stronger sense of peace and encourage public interaction, making Art-Craft Studios a landmark that residents can proudly identify with.


#### Timeline and Logistics


The project timeline spans four weeks and is to begin as soon as possible after design approval, necessary permits and logistical arrangements will be coordinated with local authorities and property owners to ensure smooth execution.

#### Conclusion


In conclusion, the artistic mural installation on the Art-Craft Studios building represents a collaborative effort to enhance urban aesthetics, celebrate cultural diversity, and promote community pride. Through this transformative project, we envision a lasting legacy that enriches the fabric of the Cudell neighborhood and inspires future generations.













# **Cleveland City Planning Commission**

### **Special Presentations**



CITY of CLEVELAND

**CITY PLANNING COMMISSION** 

August 2, 2024

Presenter: Calley Mersmann, City of Cleveland Sarah Davis, Staff Planner

Mobility Plan Introduction: For Informational Purposes Only



### City of Cleveland

### **Cleveland Moves**


5-year Multimodal Transportation Plan July 2024 Update



We're working to make it safer, more convenient, and more comfortable to get around Cleveland

- Committed to Vision Zero (2022)
- Expanded our mobility team
- Awarded SS4A and other funding
- Advancing designs for both the Superior and Lorain Midway
- Installing speed tables
- And more!





Cleveland Moves - Cleveland's 5-year transportation plan - will:


- Update the 2007 Bikeway Master Plan to recommend a connected bike network for riders of all ages and abilities for 3-year rapid implementation
- 2. Take a deep dive into bicycle and pedestrian safety issues to identify priority investments to make walking and rolling safer and more comfortable for everyone
- 3. Review existing programs and policies and address gaps related to walking, rolling, and riding bikes
- 4. Develop the look and feel of the Midway Bikeway Network
- 5. Integrate ongoing projects and new recommendations into a 5-year prioritization and implementation plan



We need your help to get this right

This summer, we'll be in the community listening to the experiences of Clevelanders. We'll attend community festivals, meetings, and concerts and popup at local grocery and convenience stores.

We will share recommendations in the fall, and finalize our new plan in early 2025.



Visit <u>www.clevelandohio.gov/cleveland-moves</u> to learn more and share your experiences

- Add to our interactive map
- Sign up for email updates
- Follow our progress



# **Cleveland City Planning Commission**

### **Administrative Approvals**



Ordinance No. 716-2024 (Introduced by Councilmembers Kazy and Griffin – by departmental request): Determining the method of making the public improvement of repairing and improving the filters at the Nottingham Water Treatment Plant; authorizing the Director of Public Utilities to enter into one or more public improvement contracts to construct the improvement; and authorizing the director to employ one or more professional consultants necessary for the improvement. CITY of CLEVELAND MAYOR JUSTIN M. BIBB CITY PLANNING COMMISSION

# **Cleveland City Planning Commission**

### **Director's Report**



CITY of CLEVELAND MAYOR JUSTIN M. BIBB CITY PLANNING COMMISSION

**Discussion: Citywide Plan** 

- Citywide Plan discussion questions
  - Imagine Cleveland in the year 2040 what's the look, feel and experience for residents? Are we managing decline or stable and growing?
  - What concerns do you have about Cleveland as we head toward the year 2040?
  - What are your recommendations on engaging with residents, community members and civic organizations?
  - How should the public utilize the Citywide Plan? What's the most useful format?
  - Other reflections on the plan as a visioning exercise and strategic plan?

Administrative Updates

 Rules of the Planning Commission (governing policies update) – vote on ad hoc subcommittee chair and request volunteers CITY of CLEVELAND MAYOR JUSTIN M. BIBB CITY PLANNING COMMISSION

CITY of CLEVELAND MAYOR JUSTIN M. BIBB

**CITY PLANNING COMMISSION** 

City Planning Commission in the News – July 2024

- Mayor Bibb's Executive Order: Permitting Process Improvements
  - <u>Cleveland.com Paper-based to digital: Mayor Justin Bibb</u> aims to improve construction permitting in 2025
  - <u>Crain's Cleveland Five takeaways from Cleveland's plan to</u> overhaul its permitting process
  - <u>Axios Building anything in Cleveland is about to get a lot</u> easier
- Bedrock's Master Development Plan
  - <u>Crain's Cleveland Changes to riverfront plan include Tower</u> <u>City, Cuyahoga Valley Scenic Railroad depot</u>
  - <u>Cleveland.com</u> Whew! Bedrock and Cleveland wisely dump a troubling centerpiece idea from Cuyahoga riverfront plan
- Form-Based Code
  - <u>Signal Cleveland An FAQ on FBC (form-based code), a zoning</u> reform plan under way in Cleveland

Shore-to-Core-to-Shore Updates

- The Bedrock Master Development Plan will be posted on the City of Cleveland and City Planning websites. All public comments are due by Friday, September 13, 2024.
- August 5 Lakefront Future Forum event from 4:00-7:00 PM, Mall C



CITY of CLEVELAND MAYOR JUSTIN M. BIBB CITY PLANNING COMMISSION

# **Cleveland City Planning Commission**

# Adjournment

